

MICHIGAN DEPARTMENT OF NATURAL RESOURCES
GREAT BEAR LAKE


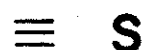





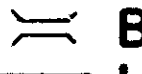




AREA 149.9 ACRES
 VAN BUREN COUNTY T.1S., R.14W., SECS. 18,19
 T.1S., R.15W., SECS. 13,24
 SURVEY AND SOUNDINGS SEPT. 27 - OCT. 5, 1965

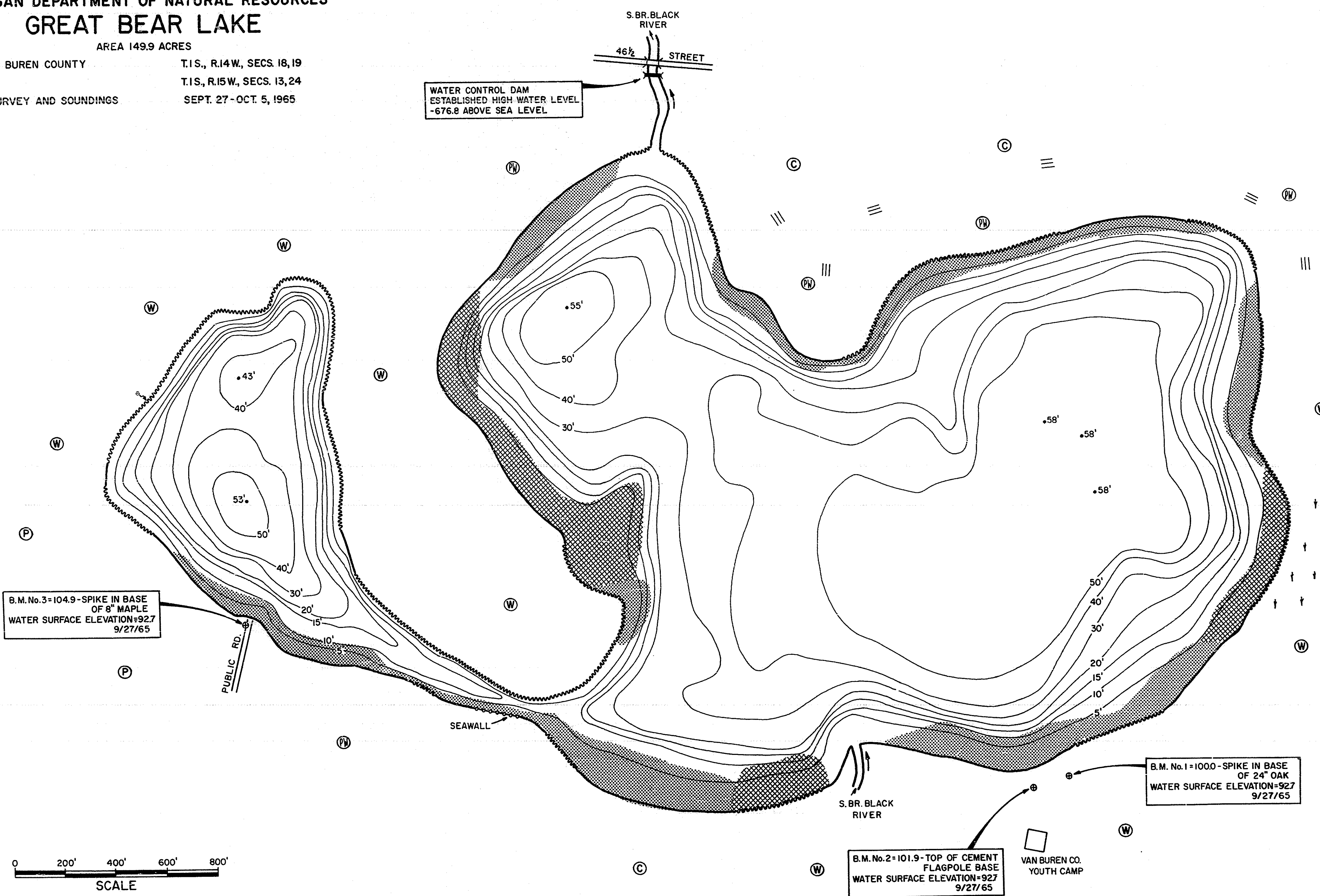
LEGEND

BOTTOM

-  Sand
-  Organic
-  Marl

SHORE FEATURES

-  Encroaching shore
-  Steep slope
-  Wooded
-  Partly wooded
-  Pasture
-  Cultivated
-  Brush
-  Spring
-  Bridge
-  Improved road
-  Inlet or outlet
-  Dam



WATER CONTROL DAM
 ESTABLISHED HIGH WATER LEVEL
 -676.8 ABOVE SEA LEVEL

B.M. No. 3=104.9-SPIKE IN BASE
 OF 8" MAPLE
 WATER SURFACE ELEVATION=92.7
 9/27/65

B.M. No. 1=1000-SPIKE IN BASE
 OF 24" OAK
 WATER SURFACE ELEVATION=92.7
 9/27/65

B.M. No. 2=101.9-TOP OF CEMENT
 FLAGPOLE BASE
 WATER SURFACE ELEVATION=92.7
 9/27/65

