

Figure 13.–Soil associations in the River Raisin watershed. Data from: Michigan Water Resources Commission 1965.

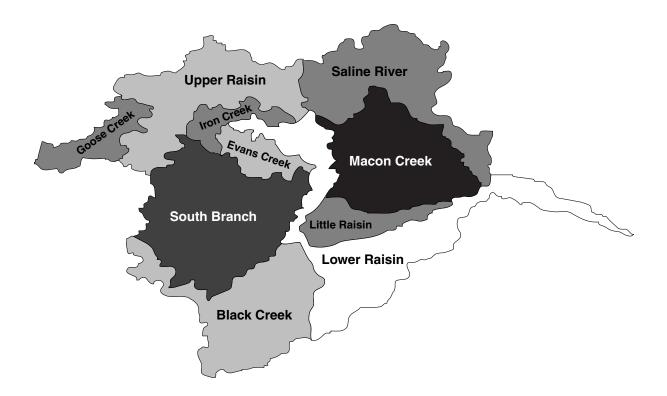


Figure 14.-Major sub-basins of the River Raisin watershed. Data from: Roth 1994.

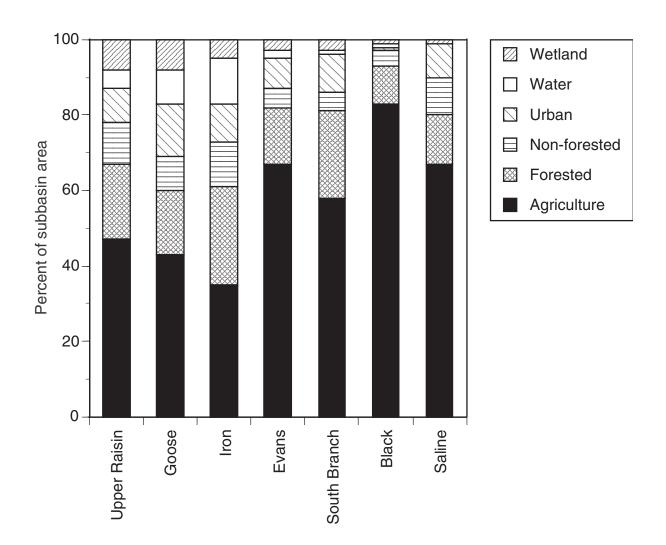


Figure 15.–Land uses in seven major sub-basins of the River Raisin watershed. Land uses are given as the percentage of land area. Data from: Roth 1994.

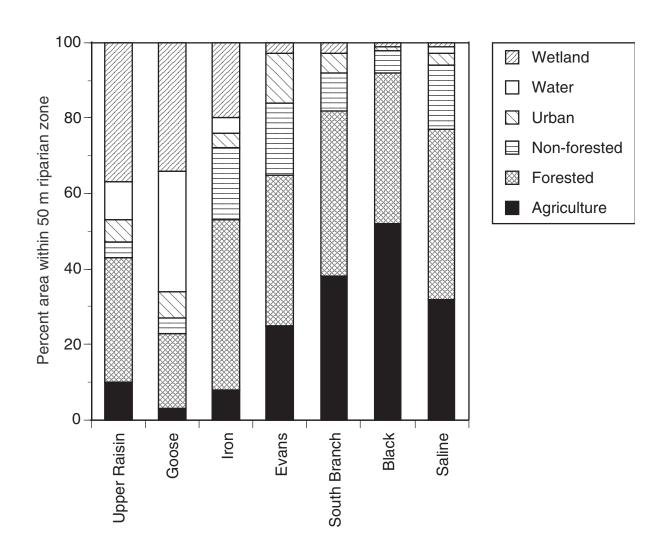


Figure 16.–Land uses in a 50 meter riparian zone (50 m each bank, 100 m total width) for seven major sub-basins of the River Raisin watershed. Land uses are given as the percentage of land area in 50 m of the stream, for the entire stream length. Data from: Roth 1994.