

Sault Ste Marie Mgt Unit

## Michigan Department of Natural Resources - Forest Resources Division

**TIMBER SALE MAP** 

Sale Number 45-104-25

Date 07/11/2025

Page

1

This information provided by authority of Part 525, 1994 PA 451, as amended. Forest Management Unit County Mapped By: Plato

Mackinac

0.5

Scale 1:15,840 Of 1

Township 44N

Range Section(s) and 11W

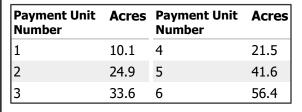
SESE: Subdivision(s) Sec. 10 SENE; Sec. 11 N1/2SE; Sec. 11 S1/2NW,NENE,S1/2NE,N1/2SW; Sec. 12 SWNW; Sec. 2

Cruised By: Contractor

Cover Type				
A = Aspen	J = Jack Pine	O = Oak	U = Upland Brush	
B = Paper Birch	K = Rock	P = Lowland Poplar	UM = Upland Mix Forest	
C = Cedar	L = Lowland Brush	Q = Mixed Swamp Conifer	V = Bog or Marsh	
D = Treed Bog	LM = Lowland Mix Forest	R = Red Pine	W = White Pine	
E = Swamp Hardwoods	M = Maple, Beech, Birch	S = Black Spruce	X = Non Stocked	
F = Spruce/Fir	MC = Mixed Conifer	T = Tamarack	Y = Sand	
G = Grass	MD = Mixed Deciduous		Z = Water	
H = Hemlock	N = Marsh			

Density				
= Non Stocked	5 = Pole Timber Medium			
= Seedling Sapling Poor	6 = Pole Timber Well			
= Seedling Sapling Medium	7 = Saw Timber Poor			
= Seedling Sapling Well	8 = Saw Timber Medium			
= Pole Timber Poor	9 = Saw Timber Well			

## Locator Map 1:100,000



0.25

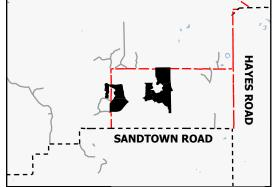
## Hungry **Heifer HW**

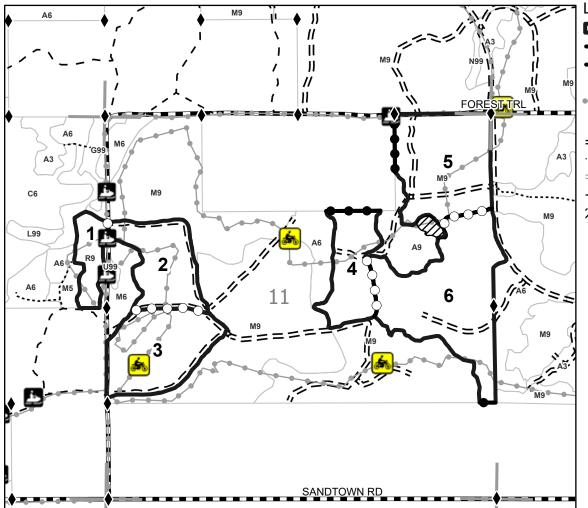
2

3

**188.1 Acres** 







## Legend

Against State (Red)

Private Line (Blue)

Payment Unit (Purple)

Payment Unit (Road)

Recreational Trails

Survey Grade Corner

= Forest Access Route

Government Gravel/Dirt

Administrative Access Only

Private Gravel/Dirt

/// Retention Areas

Use QR Code to open Map in App

